Lower Matecumbe Culvert(s) Project – Canals 150, 151, 152, 153, 155, and 157 Islamorada Village Council Meeting September 2, 2021







Peter Frezza Environmental Resources Manager

Presentation Topics

Culvert Technology Overview



Proposed Culvert Locations





Next Steps

Culvert Technology Overview

- Connect two dead end canals with pipes to increase circulation and tidal exchange
- Proven technology with ease of permitting and implementation





- Minimal impacts to residents during construction
- Quick transformation of the water quality after installation with increased dissolved oxygen and fish life

Tasks and Timeline

TASK	SERVICE	MONTHS	EST. COST
<mark>TASK 1</mark>	Feasibility Evaluation and Community Outreach	<mark>2 Months</mark>	<mark>\$5,700</mark>
TASK 2	Data Collection / Processing	4 Months	\$59,000
TASK 3	Design	6 Months	\$49,000
TASK 4	Permitting	9 Months	\$10,300
TASK 5	Contractor Procurement	11 Months	\$4,100

Feasibility


 Determined utility type and providers within the proposed alignment

- **O**Telephone AT&T
- **OFiber Optics FDOT VI ITS**
- **OWater FL Keys Aqueduct**
- OElectric FL Keys Electric Cooperative

OSewer – Islamorada

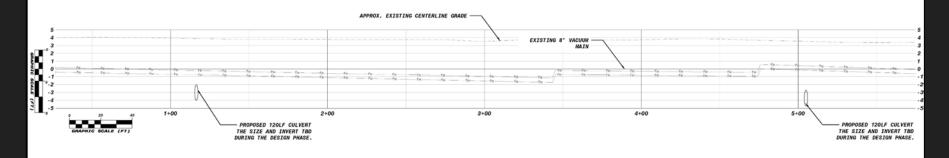
• Created conceptual plan and profile for the culvert locations to identify any sensitive environmental resources, utility and private property impacts

Proposed Culvert Location #1 – Canal 153 / 155 Palm Drive



Proposed Culvert(s) - Palm Drive Location #1A & 1B – Canal 153 / 155 – cont.

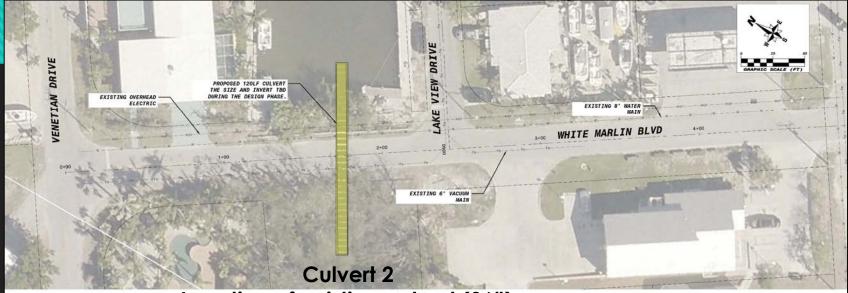




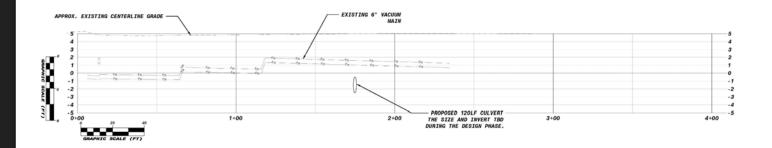
Proposed Culvert Location #2 – Canal 152 / 153 White Marlin Blvd




Proposed Culvert - White Marlin Blvd. Location #2 – Canal 152 / 153 – cont.



Location of existing culvert (36")

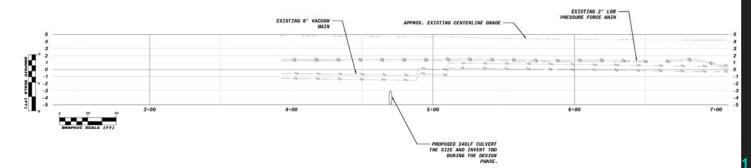


Proposed Culvert – Gulfview Dr. Location #3 – Canal 150 / 152



Proposed Culvert – Gulfview Dr. Location #3 – Canal 150 / 152 – cont.



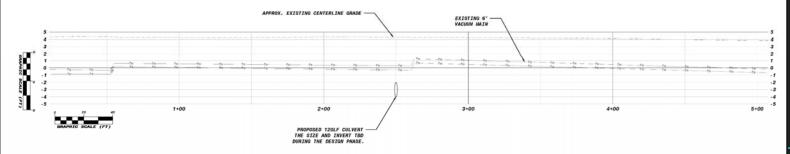


Proposed Culvert – Sandy Cove Ave. Location #4 – Canal 150 / 151



Proposed Culvert - Sandy Cove Ave. Location #4 – Canal 150 / 151 – cont.

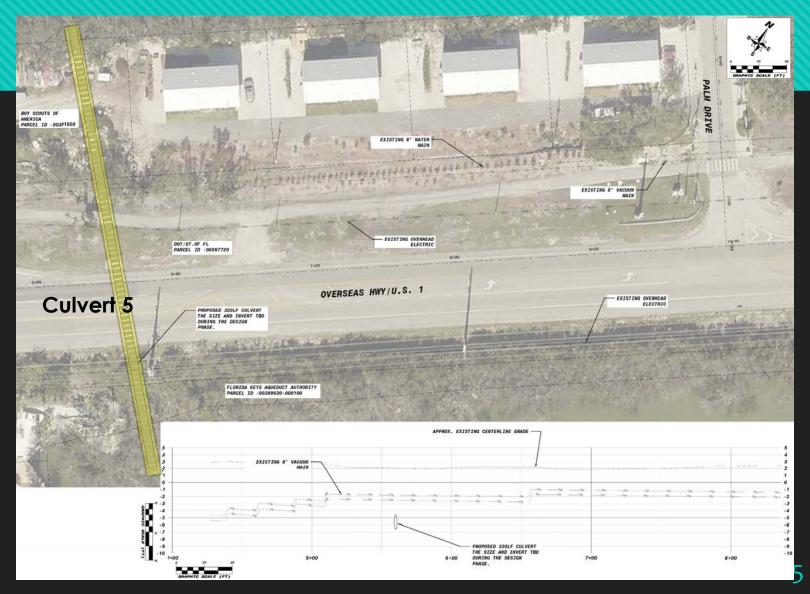




Proposed Culvert – Under US1 Location #5 – Canal 155 / 157



Proposed Culvert - Under US1 Location #5 – Canal 155 / 157 – cont.



Public Outreach

- Identified the 6 private property owners for each of the culvert locations
- Sent emails and called to discuss the project and obtain feedback on the proposed projects
- Most property owners were amenable to the project and working with the Village on establishing access agreements for the culverts.

Culvert Location	Property Ownership (Private, Public or Both)	Access and Easement Interest (Yes or No)
#1	Both	Yes
#2	Public	Yes
#3	Both	Yes
#4	Both	Yes & No
#5	Both	Yes

	Approve	Approval of Task 2 in FY 21-22 budget to move forward with Data Collection/Processing & Continued Community Outreach (\$59,000)
	•	
Next Steps	Obtain	Obtain Council approval to move forward with the design and permit for the projects
Steps		
	Work on	Work on access and easement agreements with the private property(s)
	Identify	Identify funding for the construction
	•	
	Prepare and solicit	Prepare and solicit the request for proposals to construct the projects
	Obtain	Obtain Council approval on moving forward with the construction

Thank You